
AN ALBUM of JAMES P. HOWLEY'S PHOTOGRAPHS



Compiled by Robert C. Hollett and William J. Kirwin

St. John's

English Language Research Centre

Memorial University of Newfoundland

February 2010

Preface

A collection of photographs was passed to G.M. Story by the Howley family at the time that the typescript of "Reminiscences" was sent for an evaluation. The photos were among those J.P. Howley saved from his views of scenes and activities during his summer explorations in Newfoundland.

The photos are presented here, keyed to the identifications which Howley wrote on the back of each view. As far as possible, the photographs have been traced to each scene in his narrative where Howley snapped the picture. That is, No. 4 also records the page in the online version of *Reminiscences*, [1161], where Howley describes the boom containing pine logs on the Exploits River. Pictures lacking page numbers cannot with certainty be traced in the narrative.

The photos are located in the English Language Research Centre, Memorial University, in the Howley *Reminiscences* file. We are grateful to Don Walsh, Digitization Specialist, for preparing the Howley photographs and creating this website.

William J. Kirwin

2 September 2009


The captions quoted below are exactly as those written by J.P. Howley. The bracketed numbers refer to page numbers in *Reminiscences* which contain probable references to Howley photographing the scene.

- 1. [1095] Grand Fall of the Exploits River in 1875
- 2. Bishops Fall as it was in 1875
- 3. [1094] Looking up the Exploits from Upper Sandy Point
- 4. [1094] Boom containing 28,000 pine logs. at High Point Exploits River
- 5. [1095] Buchan's rock, lower end Grand Falls cannon [canyon] Exploits River
- 6. [1095] Island on the Exploits River above Grand Falls
- 7. View above Kitty's Brook fall, looking down
- 8. Kitty's Brook fall. Eastern Branch of the Humber.
- 9. Fall on Kitty's Brook near Sandy Lake
- 10.Marble Mountain Lower Humber
- 11.[1214] Nicholls' clearing Humber River above Deer Lake
- 12.[1215] Camp at commencement Grand Lake portage Junction Brook Humber
- 13.[1216] Portaging boat to Grand Lake
- 14. View at Birchy Pond upper Humber
- 15.[1219] Scene on Willow Steady, Humber River 1891
- 16. View on the Humber River looking across the River. Cascade in distance
- 17.[1454] View on N.W. Brook Clode Sound above Chain Bridge,
- 18. Railway cut near Gambo, Bonavista Bay
- 19.[1476] View from summit of Gaff Topsail
- 20.[1536] Kitty's fall Kittys Brook
- 21.[1484] Shack near Millerton Junction, near Joe Glodes Pond
- 22.[1777] Horse Mackerel on the beach of Miller Island
- 23. Chapel of the Micmacs, Conne River
- 24. View on the Exploits River looking down near junction of Sandy Brook
- 25. Lumbermens Camp at Badger Brook Exploits River
- 26. Junction of Badger and Exploits Rivers
- 27. View on Deer Lake Looking up.
- 28. Head of Deer Lake Humber River
- 29.Lower end Deer Lake, Humber R
- 30. Foot of Deer Lake Humber River
- 31. View on Deer Lake looking up Lake from the foot
- 32. Looking down the lower Steady of the Humber River
- 33. View on Upper Steady Humber River
- 34. View on Upper Steady Humber River
- 35.Looking up Grand Lake, Seal Island in foreground
- 36. Scene on Upper Steady Humber River
- 37. Steady Brook fall Lower Humber
- 38.Birdseye view of Grand Lake
- 39.Beaver house near MacGregor

See also: Reminiscences of Forty-Two Years of Exploration in and about Newfoundland.



1. [1095] Grand Fall of the Exploits River in 1875



2. Bishops Fall as it was in 1875







5. [1095] Buchan's rock, lower end Grand Falls cannon [canyon] Exploits River





7. View above Kitty's Brook fall, looking down



8. Kitty's Brook fall. Eastern Branch of the Humber







11. [1214] Nicholls' clearing Humber River above Deer Lake



12. [1215] Camp at commencement Grand Lake portage Junction Brook Humber




13. [1216] Portaging boat to Grand Lake





15. [1219] Scene on Willow Steady, Humber River 1891





17. [1454] View on N.W. Brook Clode Sound above Chain Bridge








20. [1536] Kitty's fall Kittys Brook



21. [1484] Shack near Millerton Junction, near Joe Glodes Pond



22. [1777] Horse Mackerel on the beach of Miller Island



Chapel of the Micmacs. Conne River



24. View on the Exploits River looking down near junction of Sandy Brook



25. Lumbermens Camp at Badger Brook Exploits River







28. Head of Deer Lake Humber River



29. Lower end Deer Lake, Humber R





30. Foot of Deer Lake Humber River






32. Looking down the lower Steady of the Humber River












37. Steady Brook fall Lower Humber





39. Beaver house near MacGregor